

## 13<sup>th</sup> Annual Water Conference

APRIL 15, 2018

Alex Carter OCD-DRU

Sam Martin CPRA

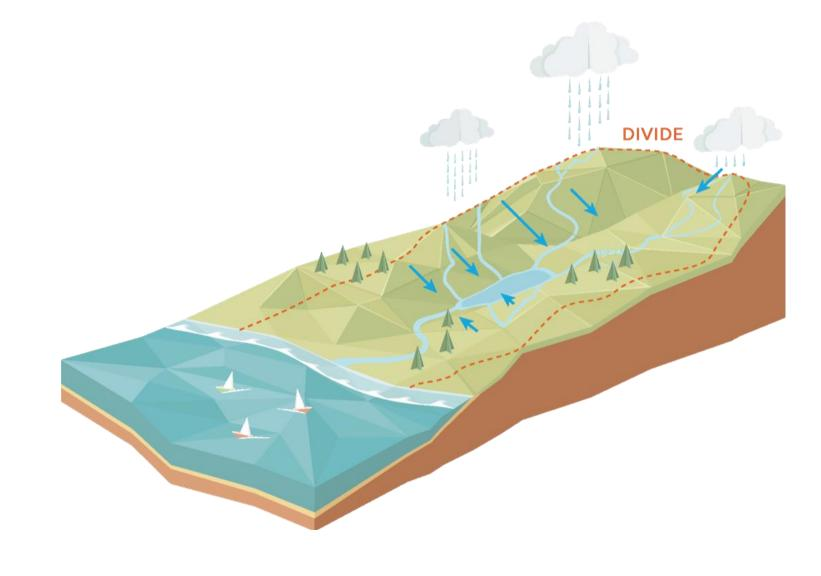
Jeffrey Giering
GOHSEP



working together for sustainability and resilience

## What is a Watershed?

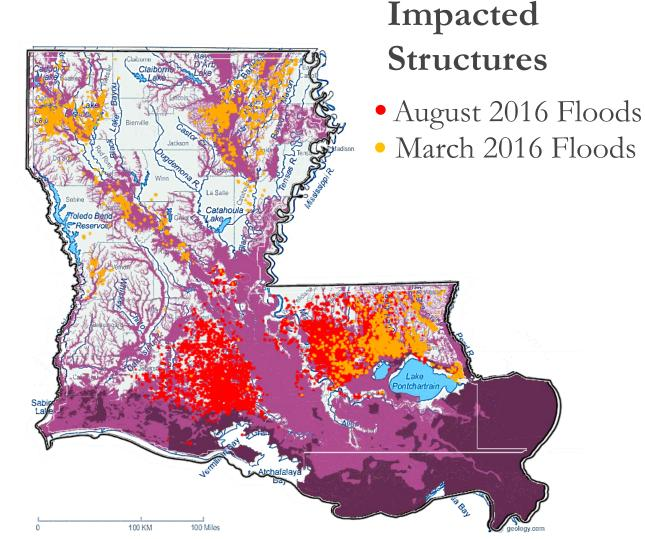
A watershed is an area of land that all drains to a single point.





## 2016 August & March Floods

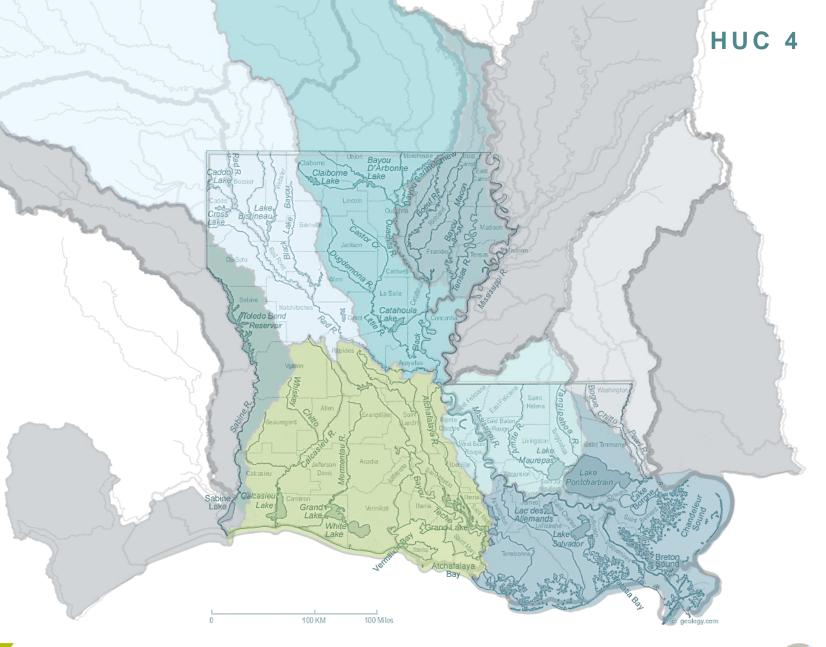
Combined total of 145,000 structures impacted





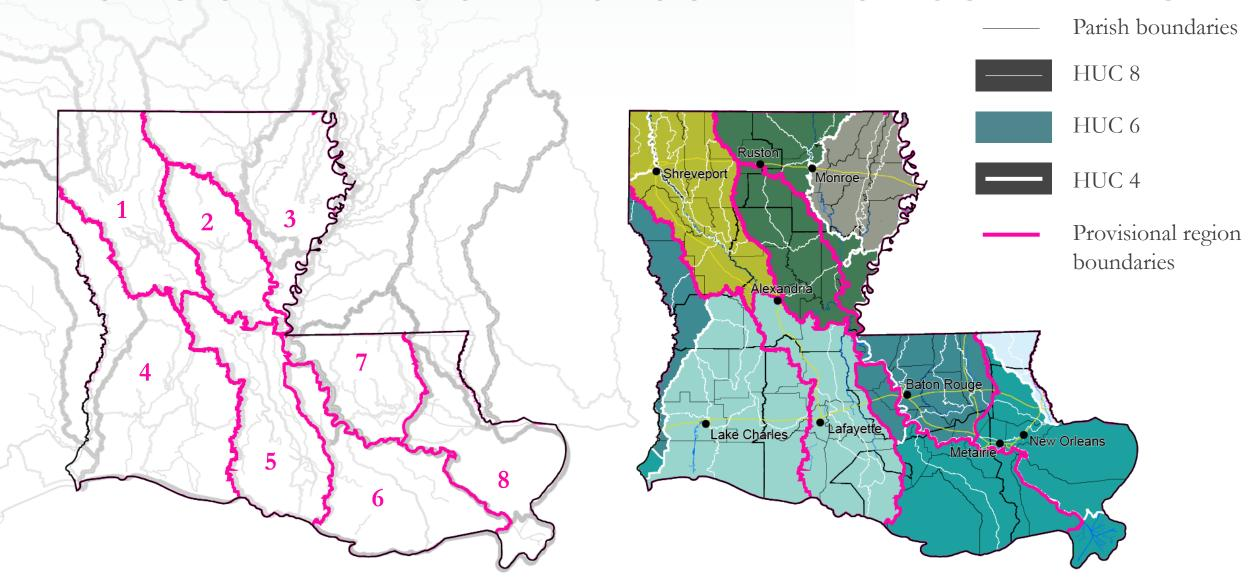
### Louisiana's Watersheds

Our watersheds are not defined by our political boundaries.





#### PROVISIONAL REGIONAL GEOGRAPHIC BOUNDARIES







# Water Knows No Boundaries

It requires a new way of thinking

It requires a watershed approach

We need to address inland AND coastal flooding to mitigate future flood loss



"It's harder.

It requires more work.

It's politically risky, but it is THE RIGHT THING TO DO."

Governor John Bel Edwards



How is the Louisiana Watershed Initiative different?

Utilizes funding in a proactive rather than reactive approach.

The goal is to improve water management before the next disaster



### LOUISIANA WATERSHED NITIATIVE

working together for sustainability and resilience













#### HOW DO WE ADDRESS FLOODING?

#### **DATA**

- Understanding flood risk
- H&H modeling
- Smarter and objective decision making

#### COLLABORATION

- Flood waters cross political boundaries
- Watershed-based decision making
- Sharing resources

#### BUILDING BETTER

- Targeted investment in flood control projects
- Encouraging development out of harm's way
- Reducing risk through building and development practices

#### Eligible Activities:

- Coalition-building
- Policy development/evaluation
- Grant application support
- Other non-structural activities that support floodplain management and risk reduction
- Program development
- Planning/plan alignment efforts
- Outreach, education, and training



## PROGRAM DESCRIPTION ELIGIBLE APPLICANTS

Planning and Development Districts (PDDs)

Metropolitan Planning Organizations (MPOs)

Watershed-Based Regional Entities (Groups of Parishes and other local / regional governments that convene within a defined watershed-based region)

#### ANTICIPATED TIMELINE

Spring 2019 – Council presentation and webinar

Summer 2019 – Open NOFA

Fall 2019 – Award Notices

### Provisional Regional Steering Committees

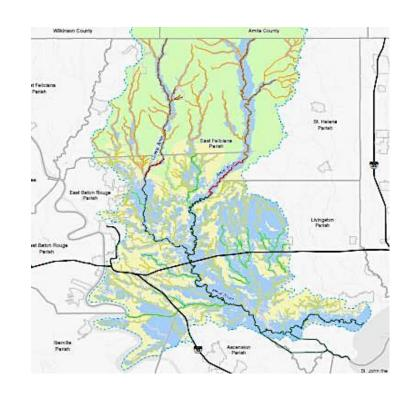
Sharing responsibility for resilient decision-making and implementation



### Overall Approach

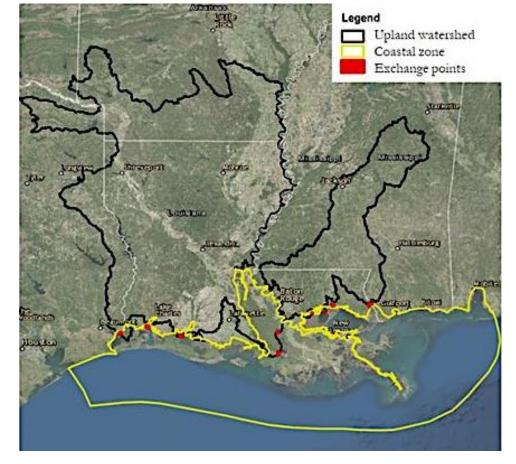
#### STATEWIDE DATA & MODELING

- Enhanced data inputs: rain and stream gauges, LiDAR, etc.
- Expert leadership on modeling design, maintenance, and usage/storage
- Predictive, contiguous modeling framework - models will "talk to each other"



### Statewide Modeling Framework STRATEGY AND SEQUENCE

- DOTD will facilitate procurement
- Projected advertisement posted to DOTD website
- Regional stakeholders & agencies able to provide input in accordance with DOTD's procurement process
- Models sequenced around watershed boundaries in accordance with data availability



- **★** @LAWATERSHEDINITIATIVE
- ☑ WATERSHED@LA.GOV

## Thank You

